### Perspectives on Biosurveillance Data for Use in Transport and Fate Modeling

#### Gayle Sugiyama NARAC/MAAC Program Leader Lawrence Livermore National Laboratory

#### Institute of Medicine Standing Committee on Health Threat Resilience December 6, 2010

The Department of Homeland Security sponsored the production of this material under the Department of Energy contract DE-AC52-07NA27344 for the management and operation of Lawrence Livermore National Laboratory. The Department of Homeland Security sponsored part of the production of this material. LLNL-PRES-463482

### IMAAC Provides Critical Information to Protect the Public and the Environment



The Interagency Modeling and Atmospheric Assessment Center (IMAAC) "provides a single point for the coordination and dissemination of Federal dispersion modeling and hazard prediction products that represent the Federal position" during actual or potential incidents under the National Response Framework.



The IMAAC is not intended to replace or supplant the atmospheric transport and dispersion modeling activities that are currently in place to meet agency-specific mission needs.

### IMAAC is Led by DHS and Supported by Seven Other Federal Agencies

- Created by the Homeland Security Council in 2004
- Led by the Department of Homeland Security (DHS), which provides the IMAAC Director
- Partnership between eight Federal agencies each with supporting capabilities and/or responsibilities for plume modeling
- DOE's National Atmospheric Release Advisory Center (NARAC) serves as the IMAAC operations hub





### **IMAAC/NARAC Provides Services and Products to Inform Emergency Response Decisions**

- Provides 24/7 modeling analyses for major airborne releases of hazardous chemical, biological or radiological material
- Quality assures products before distribution
- Updates modeling based on field measurement data
- Distributes product to agencies involved in the response
- Explains and interprets plume model results, assumptions, and uncertainties
- Maintains subject matter experts along with a suite of simulation tools and associated databases and real-time data feeds






### IMAAC/NARAC Standard Products Are Developed with Interagency Review and Consensus

U

- Standard technical plot sets
  - Plume hazard areas
  - Affected population numbers
  - Health effects based on public exposure guides
  - Protective action guide levels
  - Geographical information
- Multi-page consequence reports
  - Expanded descriptions
  - Input data and assumptions
  - Interpretation guides
- Plain language Briefing Products providing guidance on actions decision makers should consider
- GIS layers
  - ESRI / GIS Shape fileoutput
  - Google KMZ output



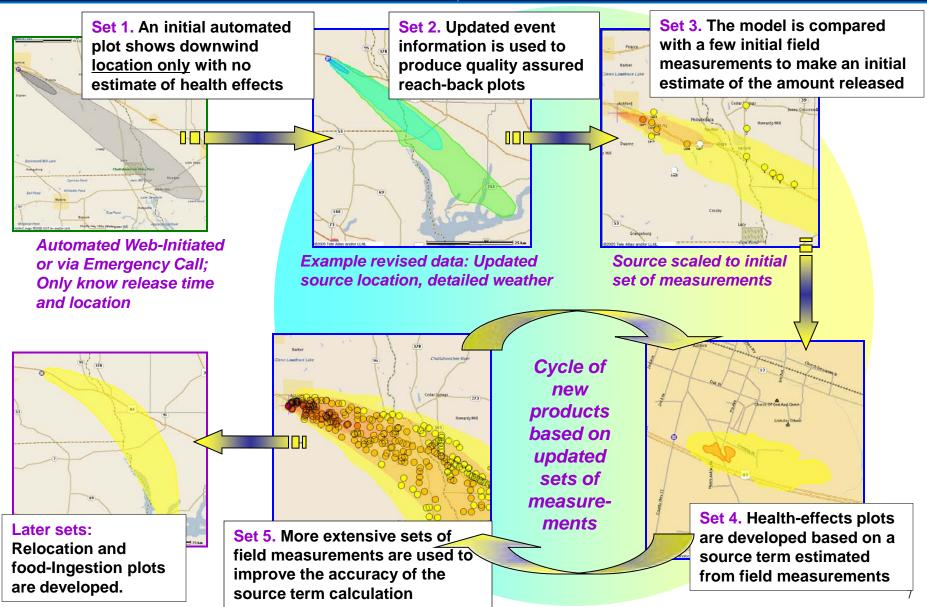
### Products Inform Decisions on Evacuation/Sheltering, Relocation, Worker Protection, and Sampling Plans



- Guide safe approach routes
- Site incident command posts or resources
- Deploy field monitoring teams (sampling plan guidance)
- Assist in evacuation, shelteringin-place, and relocation decisions
- Inform need for personal protective equipment (PPE)
- Estimate potential impacts on and contamination of critical infrastructure
- Estimate potential number of casualties requiring hospital or medical treatment
- Determine areas where agricultural crops may be contaminated (human food and animal feed)



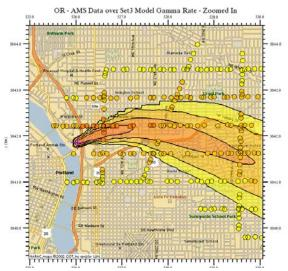
### Standard Operational Procedures Couple Modeling and Monitoring in a Cyclical Process



# Fate and Transport Modeling Can Benefit from a Wide Range of Biosurveillance Data



- Fate and transport analyses use both models and data
  - Characterization of hazard areas and degree of contamination
  - Estimation of potential human impacts (casualties)
  - Event reconstruction (scenarios consistent with data)
  - Identification of priorities for further sampling
- Models support quality assurance, interpretation of data, and reduction of uncertainty
  - Graphical comparison of data and plumes
  - Data analysis tools to filter, group, identify / eliminate measurement data outliers
  - Interpolation / extrapolation of data
  - Tools for measurement-to-calculation ratio comparison, statistical analysis, and determination of improved source term



"No one believes a model like the person that made it. Everyone believes a measurement, except the person who made it."

# Effective Data Sharing Requires Approved Access and Interagency Protocols

- Pre-existing interagency data sharing agreements are critical to ensure timely response and analysis during an event
  - Appropriate notifications
  - Effective *two-way* communications
- Development of data-sharing protocols
  - Pre-approved access (credentialing)
  - Selection and control of type and level of data to be shared with different user communities
  - Proper handling of sensitive data
  - Secure electronic data access and push/pull distribution methods
- Challenges
  - Diversity and number of different biosurveillance data providers and systems
  - Diversity and different types of biosurveillance data consumers
  - Federal, state, and local coordination

## Standardized Data and Formats Are Key to Effective Use and Interpretation of Biosurveillance Data

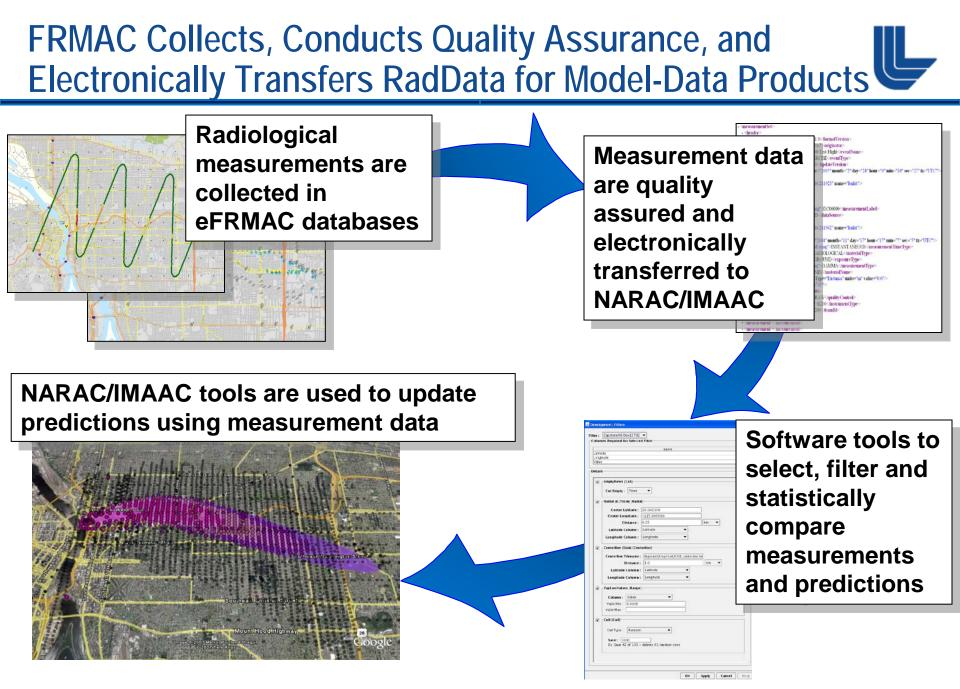


- Common standards for biosurveillance data collection (e.g., swab / swipes / vacuum, air collection, laboratory analysis)
- Standardized data formats for easy interpretation and documentation
  - Location (in standard coordinates)
  - Indoor/outdoor
  - Time of sample
  - Sample collection period (if appropriate)
  - Sampling type and volume (air collections) or area (surface sampled)
  - Detection sensitivity
    - Qualitative (yes/no) vs quantitative
    - Threshold
    - Expected sampling error
    - Instrumentation precision
  - Viability information
  - Particle size distribution for bio-aerosols (not generally available)

### Data Quality Assurance and Standard Interpretational Criteria are Important to the User Community



- Community (clearinghouse) mechanism to provide:
  - Awareness of available data and providers
  - Quality assurance
  - Review of data provided from non-standard sources
  - Deconfliction of data
  - Improved speed of data sharing
  - Prioritization of further sampling to answer specific questions
- Development of interagency data interpretation standards
  - Ensure model output and data being compared are commensurate
    - Collection and integrated air concentrations for same periods
    - DNA to non-decayed concentrations
  - Ensure proper interpretation of data (e.g., mPCR cycles -> concentration levels)
  - Dose response, health effect and protective action guidelines
  - Documentation



### Spatial and Time Resolution is Critical for Accurate Event Reconstruction and Estimates of Impacts



- Time resolution of data is critical for atmospheric releases
  - Variability of weather over the collection window
  - Dynamic physical processes (winds, temperature, humidity, precipitation)
- Spatial resolution from multiple data points needed
  - Sufficient sampling to ensure representative data (hot/cold spots)
  - Null data as important as positive detections
- Environmental heterogeneity affects data samples
  - Urban structures and surfaces
  - Vegetation
- Details of outdoor release determine indoor impacts (infiltration)
  - Release duration
  - Building air-exchange rate (duration relative to plume duration)
  - Non-linearity of dose-response relationship

### Background, Degradation, and Secondary Transport Can Complicate Biosurveillance Data Interpretation



- Pre-event characterization of environmental background may be critical to post-event interpretation of airborne bioagent data
- Degradation processes may significantly affect detection (and viability)
  - Sorption
  - Weathering
  - UV
  - Humidity
- Contaminants move within the environment
  - Deposition rates vary with surface type and environmental conditions
  - Resuspension
  - Tracking (people, vehicles, animals)
  - Fomite transfer
  - Re-aerosolization / re-deposition
  - Precipitation and run-off

# Incorporation of Diverse Data Types has the Potential to Improve Consequence Assessment

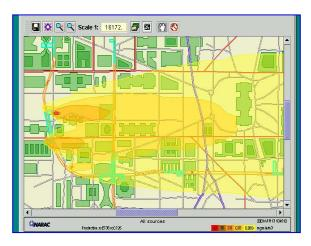
U

15

- Non-traditional data
  - Indoor exposures (infiltration / exfiltration)
  - Medical data / epidemiological analyses to inform bioaerosol release event reconstruction and vice versa
  - Intel
  - Airborne animal and plant disease spread
- Challenge: communications between different scientific communities
  - Proper interpretation of disparate data by different users
  - Coupled models (indoor, outdoor, epi)
  - Development of community standard data and data-model products to be shared by and with biosurveillance community



Source: EPA ENERGY STAR



The coupling of diverse biosurveillance data and models can reduce uncertainties and speed confirmation and characterization of biological release events.

### **Contact Information**











#### NARAC/IMAAC

Web: <u>https://narac.llnl.gov</u> Email: <u>narac@llnl.gov</u>

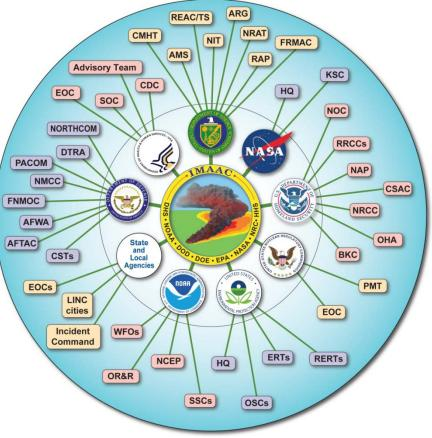
arac.llnl.govhttps://imaacweb.llnl.govInl.govimaac@llnl.govRoutine Business: 925-424-2722Z Emorgonov Phone: 925-424-6465

24/7 Emergency Phone: 925-424-6465

### IMAAC/NARAC Provides Integrated Emergency Response in Collaboration with Over 300 Agencies



- DHS national and regional operations centers (NOC Watch, FEMA Response Watch Center, NRCC, IMATs, RRCCs)
- DOE national operations center and nuclear response assets
- DOD national operations centers and teams
- EPA operations centers and regional response teams
- HHS Secretary's Operations Center and CDC Emergency Ops Center
- NASA launch facilities and mission operations
- NOAA national centers and teams (NCEP, NOAA Response and Restoration Division)
- NRC national and regional operations centers and teams
- Interagency radiological response centers and teams (e.g., DOE-led FRMAC, Advisory Team)
- Naval Nuclear Propulsion Program
- State operations centers and response teams
- Civil Support Teams (National Guard Bureau)
- Local Integration of NARAC with Cities (LINC) pilot cities and partners



### IMAAC Has Provided Support for Numerous Real-World Emergencies



#### Examples of incidents for which IMAAC assistance was provided



May 25-26,2004 poolchemical chlorine processing plant fire in Conyers, GA



July 28, 2005 solvent plant industrial fire in Ft. Worth, TX



July 17, 2007 Barton solvents fire in Valley Center, KS



Jan 16, 2007 train derailment fire in Sheperdsville, KY



April 7-10, 2008 Kilauea, Hawaii sulfur dioxide releases



May-June, 2010 Deepwater Horizon in-situ burns